CRINS Applications: Status Update

Status Overview

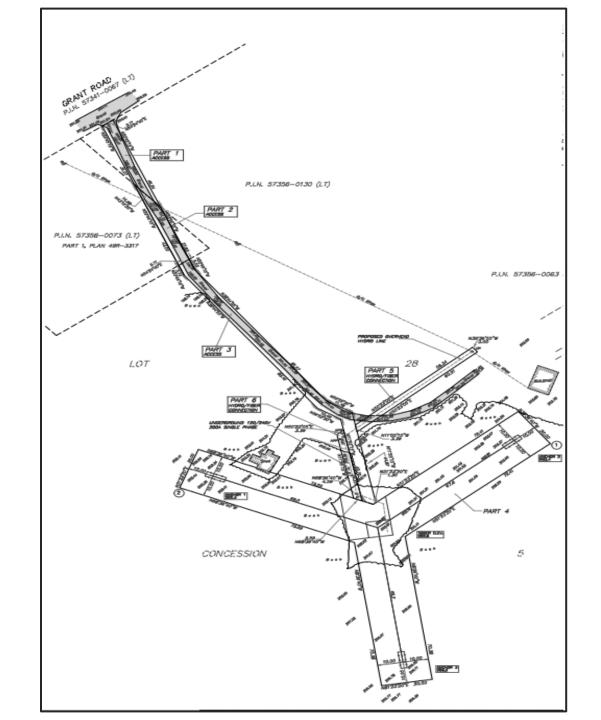
Site Name	Proponent	Status
C8713 Long Point Way & Inglis Rd.	Rogers	Tentative Approval *
C8668 Norway Lake Rd. & Calabogie Rd.	Rogers	Site Approvals *
C8711 Wolfe Rapids Rd. & Centennial Lake Rd.	Rogers	Application Submitted

* Comments from Transportation Canada and Nav Canada Pending

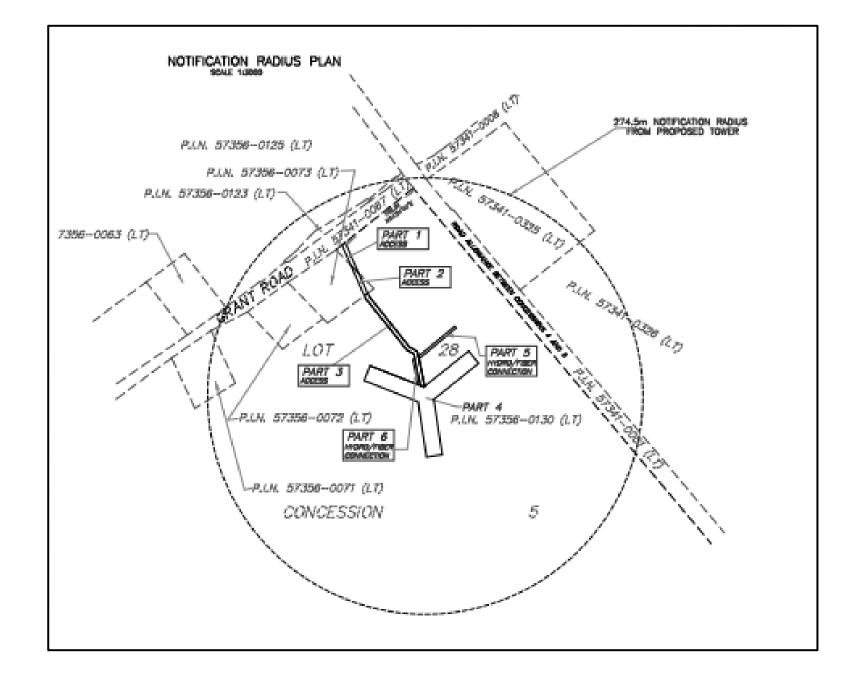
C8713 Long Point Way & Inglis Rd.

Geographic Township:	Bagot
Property Area:	26.4 ha
Tower Height:	91.5 metres
Setback from Front Lot Line:	214 metres
Setback from Side Lot Line:	157 metres

C8713: Tower Site Plan Sketch

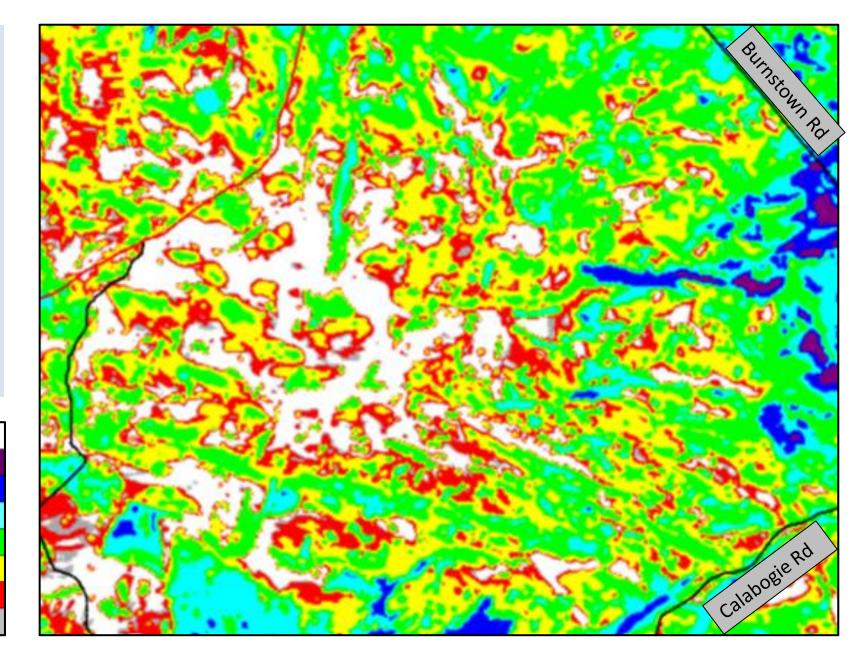


C8713: Tower Site Plan Sketch



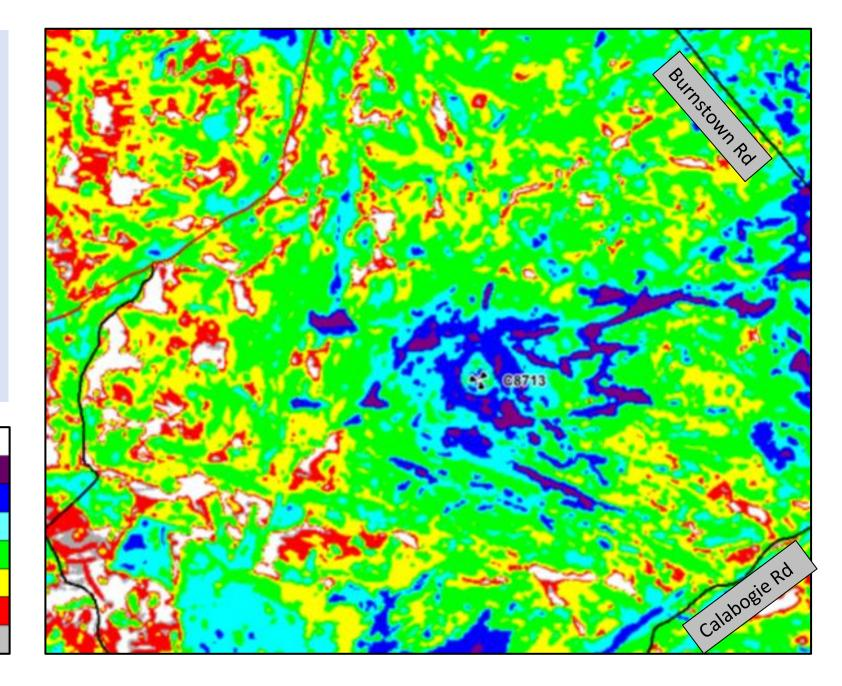
C8713: Coverage Map Before

Clutter Margin	RSRP Range
Benchmarking	-78 dBm or Greater
In-Building Dense	
In-Building Light	-98 to -88 <u>dBm</u>
In-Car	-110 to -98 <u>dBm</u>
On Street	-116 to -110 dBm
Minimum	-119 to -116 dBm
Fringe	Less than -119 dBm



C8713: Coverage Map After

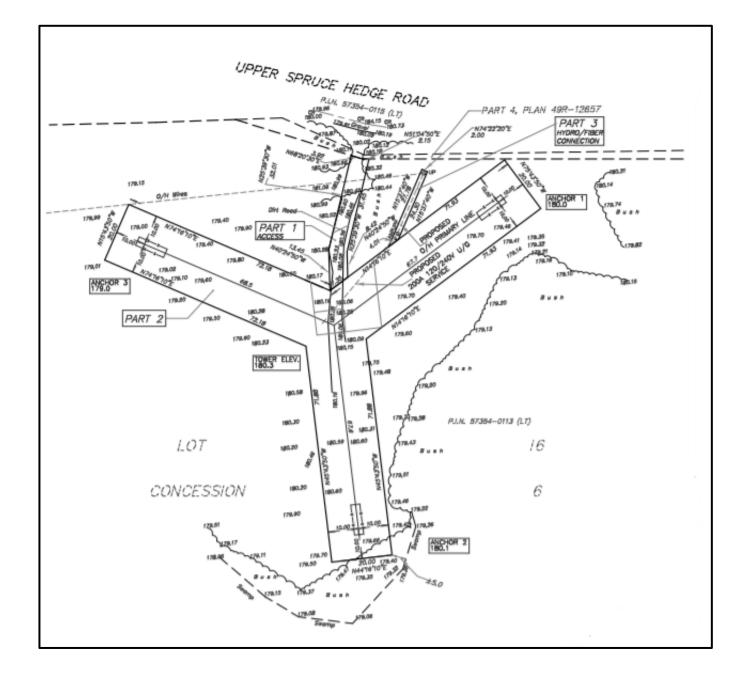
Clutter Margin	RSRP Range
Benchmarking	-78 dBm or Greater
In-Building Dense	
In-Building Light	-98 to -88 <u>dBm</u>
In-Car	-110 to -98 <u>dBm</u>
On Street	-116 to -110 <u>dBm</u>
Minimum	-119 to -116 dBm
Fringe	Less than -119 dBm



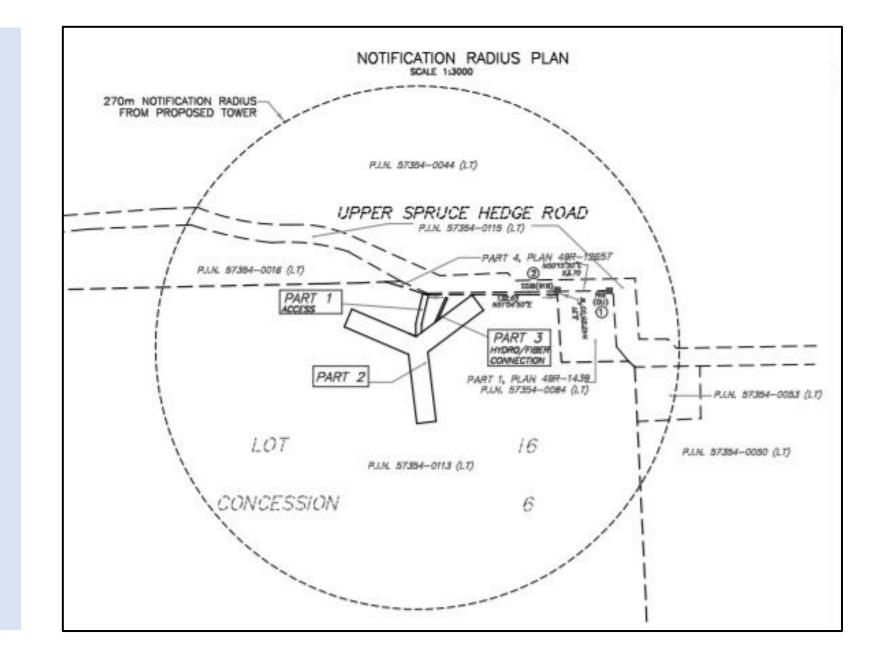
C8668 Norway Lake Rd. & Calabogie Rd.

Geographic Township:	Bagot
Property Area:	78.7 ha
Tower Height:	90 metres
Setback from Front Lot Line:	56 metres
Setback from Side Lot Line:	147 metres

C8668: Tower Site Plan Sketch

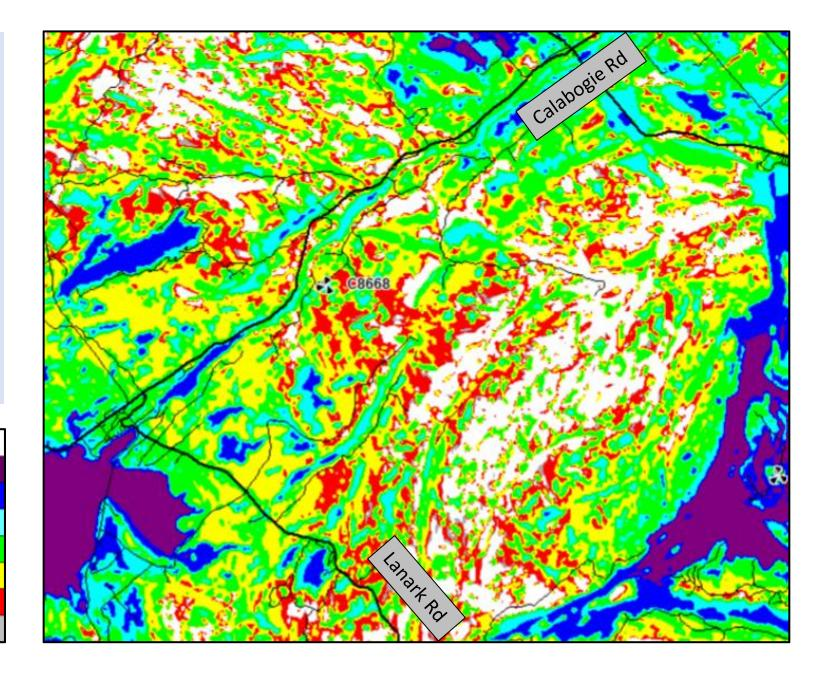


C8668: Tower Site Plan Sketch



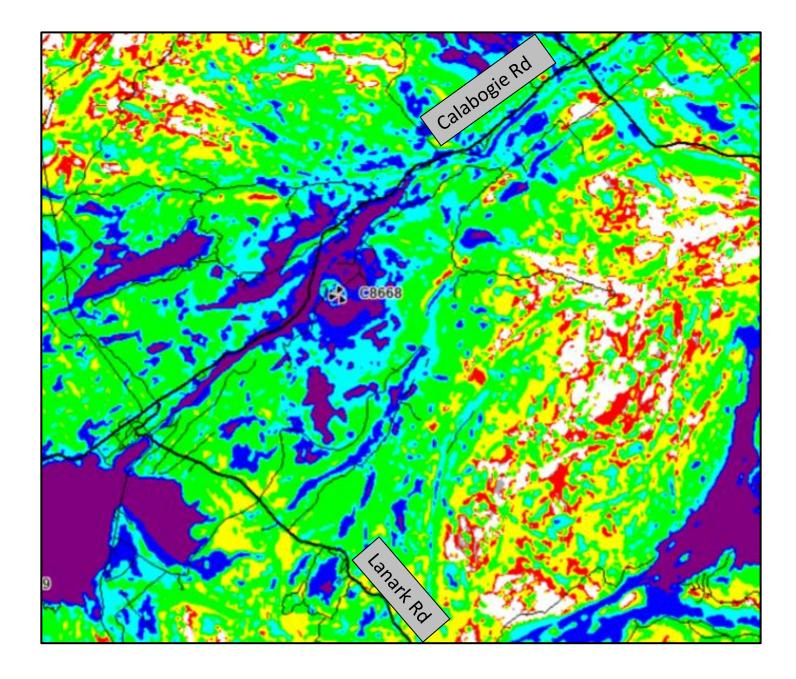
C8668: Coverage Map Before

Clutter Margin	RSRP Range
Benchmarking	-78 dBm or Greater
In-Building Dense	
In-Building Light	-98 to -88 <u>dBm</u>
In-Car	-110 to -98 <u>dBm</u>
On Street	-116 to -110 dBm
Minimum	-119 to -116 dBm
Fringe	Less than -119 dBm



C8668: Coverage Map After

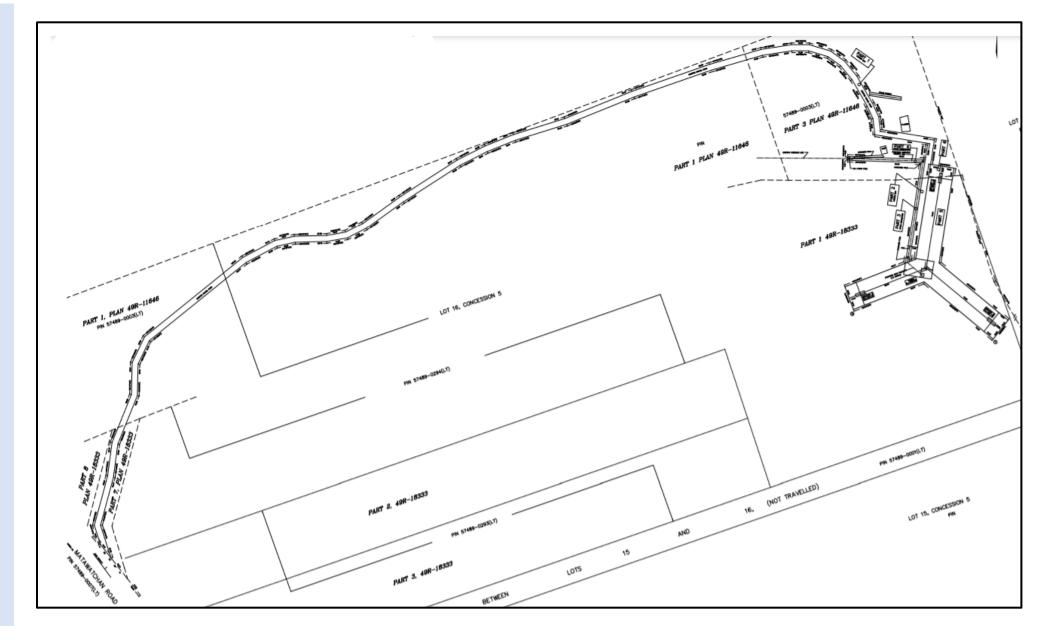
Clutter Margin	RSRP Range
Benchmarking	-78 dBm or Greater
In-Building Dense	
In-Building Light	-98 to -88 dBm
In-Car	-110 to -98 <u>dBm</u>
On Street	-116 to -110 dBm
Minimum	-119 to -116 dBm
Fringe	Less than -119 dBm



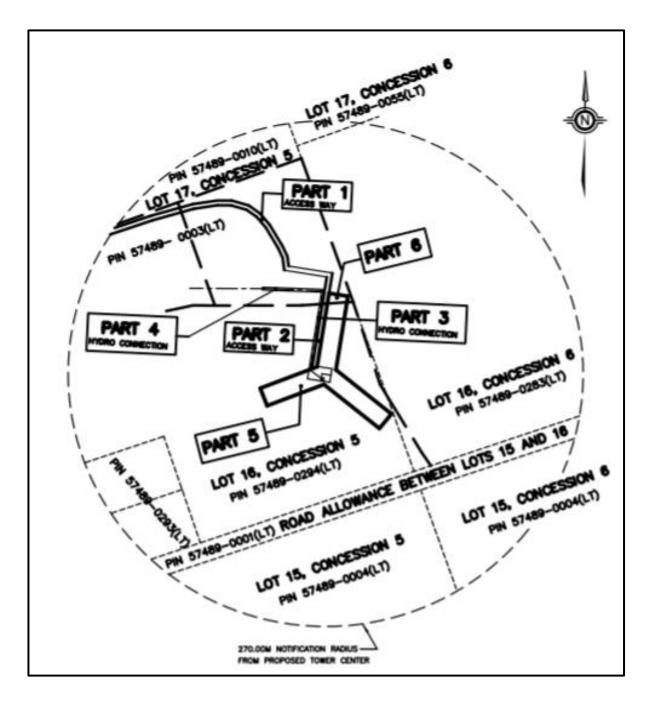
C8711 Wolfe Rapids Rd. & Centennial Lake Rd.

Geographic Township: Matawatchan 209 ha **Property Area: Tower Height:** 90 metres Setback from Front Lot Line: 1000 metres Setback from Side Lot Line: Not provided

C8711: Tower Site Plan Sketch

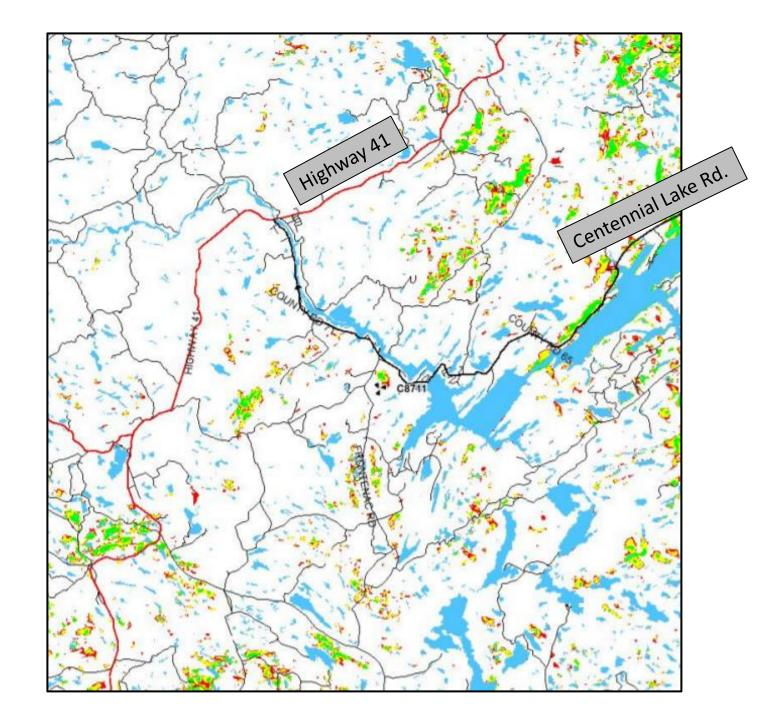


C8711: Tower Site Plan Sketch



C8711: Coverage Map Before

Clutter Margin	RSRP Range
Benchmarking	-78 dBm or Greater
In-Building Dense	
In-Building Light	-98 to -88 <u>dBm</u>
In-Car	-110 to -98 <u>dBm</u>
On Street	-116 to -110 <u>dBm</u>
Minimum	-119 to -116 dBm
Fringe	Less than -119 dBm



C8711: Coverage Map After

Clutter Margin	RSRP Range
Benchmarking	-78 dBm or Greater
In-Building Dense	
In-Building Light	-98 to -88 <u>dBm</u>
In-Car	-110 to -98 <u>dBm</u>
On Street	-116 to -110 <u>dBm</u>
Minimum	-119 to -116 dBm
Fringe	Less than -119 dBm

